The C/DPHS is an association of individuals dedicated to the preservation of the history of our community. To the preservation of the region's oral history, literary history, social history, graphic and pictorial history, and our history as represented by the region's artifacts and structures. To the preservation of this history for future generations. To the art of making this common heritage accessible to the public. And to the act of collaborating with other individuals and organizations sharing similar goals.

THE **CLAYTON/DEER PARK** HISTORICAL SOCIETY

Mortarboard

All Rights To This Material Reserved By C/DPHS

Historic Deer Park's City Center **By Peter Coffin**

Park is the intersection of the north-south Main of this intersection. In 1902, Peter Kelly finished construction of Bamonte, 1999, p.176) and shown below. the first substantial brick one story commercial

The historic (and present!) city center of Deer building in Deer Park on the northwest corner This original building is Avenue and the east-west Crawford Street and pictured in the book "Spokane and the Inland the four blocks surrounding this intersection. Northwest-Historical Images-" (Bamonte &



Photograph 1: People's Supply on January 11, 1902 at the northwest corner of Main Avenue and Crawford Street. Peter Kelly is the bearded man in the doorway and his partner, Joseph A. Reuthinger is to the right of the column. (Bamonte Photograph) (Continued on page 254)

(Continued from page 253)

From this building the west side of Main Ave- storey expansion of the Kelly Building. Phonue developed northward with brick and more tograph 2 is a view west along Crawford Street substantial wooden frame structures replacing with the two storey Kelly Building in the upper the wooden, false fronted buildings seen in right and the Kelly residence on the right cen-Photograph 1 behind the horse drawn sleigh. ter. Other significant buildings no longer pre-Most, if not all of these replacement brick sent today are the Olson Mercantile on the buildings are still standing and housing businesses in 2009.

Many later pictures of what I will call the the OK Restaurant barely visible behind it. "Kelly Building" have been preserved in the Across the railroad tracks the white two storey Lawrence Zimmerer Collection. One of the is the Commercial Hotel. earliest Kelly Building pictures in this collec-

1908 and after the completion of the second southeast corner of Main and Crawford (replaced by the present hotel building) and Jeff Moore's Saloon across Main Avenue with

tion may have been taken from a tree prior to Another Lawrence Zimmerer Collection photo-



Photograph 2: West along Crawford Street across Main Avenue prior to 1908. This picture is prominently reproduced on the wall in Yoke's Grocery Store on South Main Avenue. (Lawrence Zimmerer Photograph Collection)

(Continued on page 255)




Photograph 3: The Kelly Store with the railroad tracks, station and water tower just west across Railroad Avenue about 1908. Note that the railroad rails have no tie plates with the rails spiked directly to the ties. (Lawrence Zimmerer Photograph Collection)

(Continued from page 254)

shows the Spokane Falls and Northern Rail- ently standing in 2009 on the west side of Main road's station and water tower behind the Kelly Avenue. The Sanborn Map (Map 1) below Building. Note that the Kelly Building has no Photograph 4 is not precisely datable because signage painted on its walls. Peter Kelly died of drafting modifications after the 1915 origiin 1908 and his son O. F. Kelly inherited the nal drafting but is probably a fair representabusiness. 1920s) show large, approximately four foot tall side of Main Avenue. painted signs advertising the range of goods available in O.F. Kelly's "General Store."

Photograph 4 was taken from the southeast in graph taken from the southwest prior to 1910, about 1920 shows most of the buildings pres-All the later pictures (into the tion of the 1915 business district on the west

> Map 1 labels the Kelly Building's first floor as (Continued on page 257)



page 256

(Continued from page 255)

being occupied by a general merchandise business and a printing shop (possibly the Deer Park Union?). The second floor is labeled as a Knights of Pythias meeting hall. Northward is



Photograph 5: South on Main Avenue in August 2009. (Peter Coffin photograph)

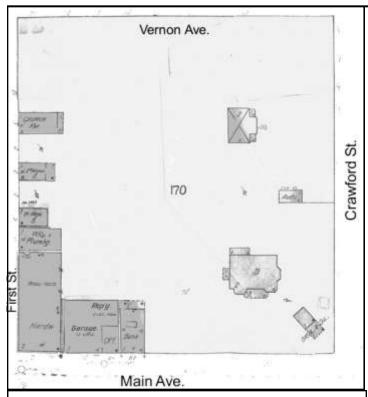
the post office, a sausage factory with a smoke house in the rear, a restaurant (labeled "LODGS $2^{nd"}$) with apartments on the second floor, a pool hall/tobacco store, another general merchandise store, and on the northeast end a drug store. Since 1915 the buildings have remained much as built with only front façade remodeling and, of course, many changes of the occupying business.

Photograph 5 was taken from the north end of the block in August 2009 and shows the building fronts as they presently look.

The Lawrence Zimmerer Collection does not have a 1910-1915 picture of the east side of Main Avenue but a 1926 photograph show most of the early buildings as they probably appeared in the period from 1910 to 1920. All of these buildings that I was familiar with in



Photograph 6: Looking south on Main Avenue in 1926. The brick building on the left behind the "Bakery" sign is a hardware store on the northwest corner of First and Main with the lighter colored building further south either a bank or an automobile repair garage. The large trees are in the Kelly residence yard and the brick building in the distance is the hotel. (Photograph courtesy of Susan Wind-Simpson) (Continued on page 258)



Map 2: The Sanborn Fire Insurance map of the first block north of Crawford Street between Main and Vernon Avenues. North is to the left and east is up. The building marked "D" is the Kelly residence.

framed automobile repair shop just to the south. Further south is a brick bank building.

Almost all of the buildings on this block have been replaced. Charles Yoke built a grocery store on the southwest corner of the block in late 1968 that is now a NAPA auto parts store. The Kelly house was moved away to southeast Deer Park to a lot on C Street the present Middle near School and the other three buildings fronting on Main Avenue were razed and with a Bank of America and its parking lot constructed on the northwest corner of this block. A winter scene is shown in Photograph 7 looking north from the corner of Main and Crawford along the east side of Main.

South of this block, across Crawford, many of the early

(Continued from page 257)

the 1940s and 1950s have been razed and replaced.

Map 2 is the Sanborn map of the full city block east of Main Avenue and north of Crawford Street. This map shows a gas and oil service station in front of the Kelly residence shown on Photograph 2. On the northwest corner of the block is a brick hardware store with a wood

A winter scene looking north on main Avenue towards the brick building on the southeast corner of Main Avenue and First Street. To the right is the Kelly residence and a corner of hotel/Mix the drug store.

Photograph

7:



(Continued on page 259)

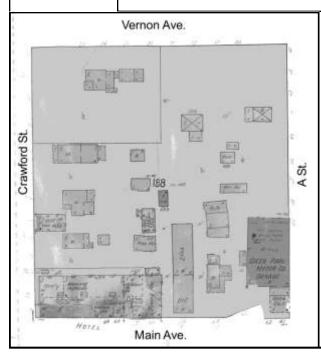
(Continued from page 258)

buildings still are standing and in use 2009. in Photo graph 8 was taken street at level looking west on Crawford after 1909 because the brick hotel building on the left has been completed, both the first storey and the upper two stories.



Map 3 shows the hotel and movie house on the north and west side of the block with the


Photograph 8: Looking west along Crawford past the new hotel on the left, the Kelly Building on the right towards the light colored Commercial Hotel seen over the boxcar on the railroad tracks. This photograph was taken after 1908 and the completion of the hotel building. (*Lawrence Zimmerer Collection*)



Map 3: A Sanborn Fire Insurance map of the business block southeast of the Main Aven u е Crawford Street intersection. North is to the left and east is up.

Deer Park Motor Company Garage on the southwest corner. The southernmost building between the Hotel and the Deer Park Motor Garage has been razed and the old Arcadia Orchard Company office has been expanded and remodeled and now contains insurance and accounting offices. The small building labeled "Off.", "conc

blks" is still standing and in the 1950's was the office for the Inland Power and Light Company and has recently (Continued on page 260)



Photograph 9: North on Main Avenue past the Arcadia Orchards office and the hotel in1912. (From Wallace Parker and the C/DPHS Collection)



Photograph 10: The Deer Park Motor Company Garage building in August of 2009. This building had been a automobile repair shop for years until recently when it became a second hand shop. (*Peter Coffin Photograph*)

been an insurance company business. The three other houses east of this building are still standing in 2009 and are in use as residences or offices.

The building in the space between the hotel and the garage marked "Off." and "Stge." was originally the Olaf Olson construction offices. During the years of the Arcadia Orchards Company operations it was the Deer Park office.

The "Deer Park Motor Company Garage" is little changed from the original construction and is shown in Photograph 8 taken in August of 2009. During the 1950's it was owned by (Continued on page 261)

(Continued from page 260)

Fred Reynolds and was a automobile/truck/farm equipment repair shop and the home of the Deer Park Auto Freight. Only recently was it remodeled into a pawn/second hand business.

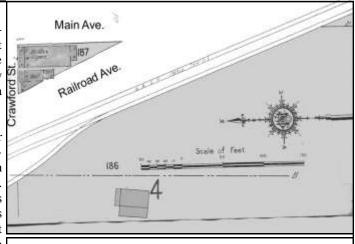
Map 4 shows the triangular portion of the city block southwest of the corner of Main Avenue and Crawford Street. The building marked "Bill'ds & Cigars" was Jeff Moore's Saloon, the small building west of it is marked "Rest" and is the OK Restaurant. My father, "Jack" Coffin told me that my grandmother, Kate Coffin, and

with none of the original buildings left.

Photograph 8 shows the backside of Jeff front of the same building. At this time I have



Photograph 11: North on Main Avenue sometime after 1908 and the completion of the main portion of the hotel. (Lawrence Zimmerer Collection)



Map 4: The Sanborn Fire Insurance map of the triangular block on the southwest corner of Main Avenue and Crawford Street. North is to the left and up is east.

one of my aunts worked there in the 1920s no pictures of the OK Restaurant. In the disafter his father E.C. Coffin died. At present an tance just right of center the brick south wall of automobile repair building occupies the site either the bank or hardware store at the southeast corner of Main Avenue and First Street can be seen.

Moore's saloon and Photograph 2 shows the As the photographs in this essay show much of Deer Park, Washington's downtown center has

changed relatively little since the main buildings were built in the period from 1900 to 1920. The largest changes were made to the east side of Main Avenue from Crawford to First Street where the entire block was razed and rebuilt in the period from 1960 to 1970.

References Cited

Bamonte, T. & Bamonte S. S., 1999, Spokane and the Inland Northwest -Historical Images -: Spokane, WA, Tornado Creek Publications, 335 p.

Anon., 1940, Fire Insurance Map of Deer Park: San Francisco, Sanborn Map Company 5 p. (Original base maps drafted Sept. 1915)

VETERANS WERE HONORED

Cold and a steady drizzle didn't prevent more than two dozen people from honoring our veterans (especially those of Norwegian heritage) on Sunday, November 8, 2009. The ceremony was held at the Zion Hill Cemetery near Clayton, Washington.

(Flag raising picture) Bugler- John P. Kowzan, Lieutenant Colonel, U. S. Army, Retired, Parker Molstad II, Richard Tufteland, Jay Wood (In VFW Hat), and SFC Allen Ashworth.

The United States and Norwegian flags were raised. A very moving version of Taps was played by U. S. Army Reserve bugler, John P. Kowzan, Lieutenant Colonel, Retired, after the flag raising. Deer Park's SFC Allen Ashworth of the U.S. Army and Jay Wood of Deer Park Veteran of Foreign Wars Post were among those who took part in the ceremony.

Members of the Spokane Sons of Norway lodge, Deer Park VFW, Zion Lutheran Church, and Clayton/ Deer Park Historical Society were present for the service honoring our veterans. Bill Sebright, reporting



Clayton/ Deer Park Historical Society Minutes, Nov. 14, 2009

In attendance: Bill Sebright, Mark Wagner, Mark reported that there is \$1,663.54 in check-Sharon Clark, Grace Hubal, Marilyn Reilly, ing. Account activity: \$114.95 paid out for Warren Nord, Lorraine Nord, Pete Coffin, supplies; deposits \$229-\$200 of which was a Betty Burdette, Bob Clouse, Mary Clouse, donation from Karen Meyer. Anne and Mel Molstad (Sons of Norway), Bob Karen Gibson, Tom Gardner, Mary Ann Longeway, Don Ball, and Lorraine Ball.

ing to order at 09:08 AM.

Thank you.

Sharon Clark, Editor, brought The Mill town Buckeye, Washington and Surrounding Area Society president Bill Sebright called the meet- 1889-1912 book for the Society to use. Bob Clouse borrowed it. Also, she brought two abstract Titles for the Williams Valley area.

Clayton/ Deer Park Historical Society Minutes, Nov. 14, 2009 (Continued)

Her brother and sister-in-law gave her a picture age. This covers mistakes that the executive of Arcadia Orchard office and a brochure of board might make. The annual premium is Deer Park businesses, circa 1920. Pete will \$1324 per year. This insurance includes disscan them. #19 to all.

Bob Clouse, Webmaster, stated that in Septem- Clayton Day, and the Fair? Does our incorpober there were 1510 hits and in October 1958 ration insure us? Does the Clayton-Drive-In's hits on our website. This was another new insurance cover us when we have our monthly record. Bob got in touch with the Wells Fargo meetings? When do we start our coverage? main office in San Francisco. One of the big These are questions we will have to answer. guns complimented us on our website. Mortarboards 18 and 19 are posted. Back-up disc Prestini display for August of 2010 was dispackets were given to Grace, Pete, Sharon, and cussed. The display will be at the Clayton Bill. Bob Clouse reported that the field trip to Grange. We have already reserved the Grange the Raspberry Ridge Retreat center is post- Hall. Bob Gibson has more easels if we need poned until the spring. He hopes that more them. We need to figure out what exhibits we people will be able to go then. Doug & Candy have besides our three Prestini paintings. War-Gintz will set up refreshments.

Pete Coffin had four pages scanned of the 1910 Marilyn Reilly and Duane Costa will find out if Clayton Critic newspaper that he got Vera we can borrow the Prestini painting the Catho-Spaulding. Bill passed around Pete's Deer lic Church owns. We will work on terra cotta Park Tribune article about Deer Park's Oldest and brickyard related displays. Tom Gardner Cemetery. Terry Keogh and Dennis Reilly took numerous pictures of Leno's paintings. have information on the cemetery from their They should be with the Loon Lake Historical childhood memories.

Cemetery on 6th & Colville Streets in Deer one had heard that before. All were asked to Park. About 12 graves will have to be moved come up with other ideas for displays. because the city will be widening the Colville. The new Catholic Church will be built east of Sharon asked if there was an update on scanthere.

Bill reported that Marie Stauffer at Standen time. We hope to have a report at the Decem-Insurance sent a quote of \$639.06 a year for ber meeting. general liability insurance. It can be financed with a down payment of \$253.52 and 9 Betty Burdette stated that we should get a remonthly payments of \$47.16. This does not lease from the people who loan some of include Directors and Officers Liability cover-

Sharon handed out Mortarboard plays theft, and accidental liability, but not terrorism. Pete asked if there is a single event insurance that we can purchase for Settlers.

ren Nord and Lyle Holcomb have given us permission to borrow their Prestini paintings. Society. According to Don Gibson, at one time, Leno was the head honcho at the Terra Marilyn Reilly talked about the Catholic Cotta Plant. We will be checking on this, as no

> ning the Owens' Museum material. The Owen family will meet and decide at Thanksgiving

(Continued on page 264)

page 263

(Continued from page 263)	Guard, Spokane Sons of Norway, and Deer
	Park VFW. Bill talked to Jay Wood of the
Prestini's memorabilia. This is to make sure	Deer Park VFW. Jay Wood stated that there
the material is covered by insurance, in case of	should be no problem having a color guard at
theft or vandalism.	Clayton Day Parade.
	Next meeting is December 12, 2009
There was a Veteran's ceremony at Zion Hill	Meeting adjourned at: 10:07a.m.
Cemetery, November 8. The U.S. and Norwe-	Respectfully submitted by Grace Hubal, Secre-

gian flags were raised by U.S. Army Honor tary

Editorial Policy Regarding Correcting Errors and/or Omissions

Information published here is compiled from many sources, including personal memo-It is often difficult or impossible to verify such recollections through outside documentaries. tion. Our editorial policy toward the veracity of personal recollections tends toward the casual since little harm is normally done by such errors. But our editorial process also invites public review and input regarding the accuracy of the information we publish, and when such review either suggests or reveals errors or items open to dispute our "Letters" department will act as a forum allowing the airing of such disagreements in an effort to ascertain the truth and correct any probable or demonstrated errors. We also believe it's important that such disagreements be recorded, even if they can't be settled to the satisfaction of all parties.

We encourage everyone to submit any arguments as to fact to the editor in writing — since the written form reduces the chance of further misunderstandings. As is standard policy, all letters will be edited for spelling, word usage, clarity, and — if necessary — contents. If advisable, the editor will confer directly with the letter writers to insure that everyone's comments and corrections are submitted in a literate, polite, and compelling manner — as best suits the editorial image of this society's publications.

Society Want Ads

WANTED: Leno Prestini artwork. If you have or have access to any paintings, sketches, or sculptures created by Clavton artist Leno Prestini please contact the Society. We would like to feature either the original artwork or photos of the same at next year's Prestini Project WANTED: Photos of local summer showing. For security reasons, the current owners of the materials may remain anonymous if that is their wish.

WANTED: Old family recipes for inclusion in a future Society recipe book. Recipes drawn from any given family's heritage are particularly desired — especially if accompanied by related family stories.

events such as the Old Settlers Picnic and Clayton Days. The photos can be old or new as long as the submitter includes a caption for the photos and has the authority to permit reproduction of the image in the Society's publications or on the Society's website.

WANTED: Any stories, photos, or examples of traditional methods of quilt making.

WANTED. Your family's story of settlement and early days in Clayton/Deer Park area.

Society Contacts

C/DPHS, Box 293, Clayton, WA 99110 Bill Sebright, society president — (sebrightba@wildblue.com) Bob Clouse, webmaster — (ramclouse@q.com) Sharon Clark. editor — (sharonclark@centurvtel.net)

Special Thanks to this month's volunteer proofreaders —Peter Coffin, Grace Hubal, Bill Sebright